# IOWA DEPARTMENT OF TRANSPORTATION

# AGENDA ITEMS/COMMISSION ORDERS

# Tuesday, November 13, 2012 Materials Conference Room Ames DOT Complex

ITEM NUMBER	TITLE	SUBMITTED BY	PAGE
D-2013-19 1:30 p.m.	*Approve Minutes of the October 9, 2012, Commission Meeting in Okoboji	Connie Page	1
	Commission Comments		
	Staff Comments		
H-2013-20 1:35 p.m.	*Administrative Rules 761 IAC 150.4(3)"c"	Paul Trombino	2
H-2013-21 1:40 p.m.	*FY 2014 Traffic Safety Improvement Program Projects	Jeremey Vortherms	4
H-2013-22 1:45 p.m.	*Transfer of Jurisdiction – U.S. 218 in Janesville, Bremer County	John Adam	5
PPM-2013-23 1:50 p.m.	*Highway-Railroad Crossing Surface Repair Program (revised 2013 and proposed 2014)	Tamara Nicholson	7
PPM-2013-24 1:55 p.m.	*Highway-Railroad Crossing Safety Program (2014)	Tamara Nicholson	10
PPM-2013-25 2:00 p.m.	*Revitalize Iowa's Sound Economy (RISE) Application – Spirit Lake (Delegation)	Craig Markley	12
PPM-2013-26 2:05 p.m.	*Revitalize Iowa's Sound Economy (RISE) Application – Story City (Delegation)	Craig Markley	15
PPM-2013-27 2:10 p.m.	*2013-2017 Iowa Transportation Improvement Program Amendment	Jon Ranney	18
2:15 p.m.	Public Input		
2:20 p.m.	Adjourn		

\*Action Item

On Tuesday, November 13, the Commission and staff will meet informally at 10 a.m. in the Materials conference room at the DOT complex in Ames. Transportation-related matters will be discussed but no action will be taken.

Form 102110wd 06-05

Division/Bureau/Office Director's Office

# DEPARTMENT OF TRANSPORTATION COMMISSION ORDER

Order No. D-2013-19

Submitted by Connie Page	Phone No.	515-239-1242	Meeting Date	November 1:	3, 2012
Title Approve Minutes of the October 9,	2012, Comr	nission Meeting in	Okoboji		
DISCUSSION/BACKGROUND:					
PROPOSAL/ACTION RECOMMENDATION:					
It is recommended the Commission	approve the	minutes of the Oc	tober 9, 2012	2, Commission	meeting
in Okoboji.					
				Vote	
COMMISSION ACTION:			Blouin	Aye Nay X	y Pass
			Cleaveland Miles	X	_
Moved by Reasner Seconded by	Wiley		Reasner Rose	X	
			Wiley Yanney	X	
Division Legal Si Director	tate Director		1 ailley	Λ	

# DEPARTMENT OF TRANSPORTATION COMMISSION ORDER

Division	/Bureau/O	ffice Director			Order No.	H-2013-20
Submitte	ed by	Paul Trombino III, P.E.	Phone No.	515-239-1111	Meeting Da	November 13, 2012
Title	Admi	nistrative Rules 761 IAC 150.4(3)"c'	1			

### DISCUSSION/BACKGROUND:

A Notice of Intended Action was published in the September 19, 2012, Iowa Administrative Bulletin (see attached rule amendment). This proposed amendment revises 761 IAC 150.4(3)"c" – Curb Ramps on Existing Sidewalks, providing for additional departmental participation in the cost of constructing curb ramps on existing sidewalks within the right of way of primary road extensions to meet the requirements of the Americans with Disabilities Act (ADA). This change allowed the department to move forward with the ADA transition plan without being dependent on funding sources from local jurisdictions and removed the department's participation cap of \$1.5 million per year and 55 percent of the construction cost. No comments or requests for oral presentations were received by the department during the public comment period.

However, concerns were expressed during the October 9, 2012, Administrative Rule Review Committee meeting regarding the removal of specific funding criteria. The department has made some changes to the attached rule amendments to help ease those concerns. The proposed changes include the following.

- The department will fund 100 percent of curb ramps on department-initiated projects to eliminate the dependence on local jurisdictions for funding.
- The department will not strike rule language that allows the department to continue funding 55 percent of the curb ramps up to \$250,000 per year per local jurisdiction on local jurisdiction-initiated projects.
- The department will not strike rule language that allows the department to participate a total amount per year. However, the department has increased the total annual program amount to \$5 million to help expedite compliance with the ADA.

## PROPOSAL/ACTION RECOMMENDATION:

It is recommended the Commission approve the attached rule amendment.

						v ote	
					Aye	Nay	Pass
COMMISS	ION ACTION:			Blouin	X		
				Cleaveland	X		·
				Miles	X	·	
Moved by	Reasner	Secondo	ed by Rose	Reasner	X	·	
				Rose	X	·	
				Wiley	X		
				Yanney	X	·	
	vision	Legal	State Director			·	
Dia	rector						

Vote

# Rule amendment as published in the September 19, 2012, Iowa Administrative Bulletin (Notice of Intended Action):

Amend paragraph **150.4(3)"c"** as follows:

c. The department may participate in the cost of constructing curb ramps on existing sidewalks within the right-of-way of primary road extensions to meet the requirements of the Americans With Disabilities Act. If the department participates, the department's share of the construction cost shall be 55 percent; the city shall prepare plans, award the contract, supervise construction, and be responsible for the remaining construction cost. However, departmental participation shall not exceed \$250,000 per year for any one city and \$1.5 million per year in total.

# <u>Proposed rule amendment to be published in December 12, 2012 Iowa Administrative Bulletin (Adopted and Filed):</u>

Amend paragraph **150.4(3)"c"** as follows:

c. If a project is initiated by the department, the department shall fund 100 percent of all curb ramps within the right-of-way of primary road extensions to meet the requirements of the Americans With Disabilities Act. If a project is initiated by a local jurisdiction, the The department may participate in the cost by funding 55 percent of the cost of constructing curb ramps on existing sidewalks within the right-of-way of primary road extensions to meet the requirements of the Americans With Disabilities Act. If the department participates, the department's share of the construction cost shall be 55 percent; the city shall prepare plans, award the contract, supervise construction, and be responsible for the remaining construction cost. However, departmental participation shall not exceed \$250,000 per year for any one city local jurisdiction and \$1.5 \$5 million per year in total.

Form 102110wd 08-11

# DEPARTMENT OF TRANSPORTATION COMMISSION ORDER

Division/E	3ureau/	Office	Highway/Pr	oject Deliv	very/Traffic a	nd Safety	Order No. H-	2013-21		
Submitted	by _	Jerem	ey Vortherm:	S	Phone No	515-239-1267	Meeting Date	Novem	ber 13, 2	012
Title	FY	2014	Traffic Safety	Improver	nent Program	Projects				
DISCUSS	SION/E	BACKGI	ROUND:							
			_	-		-half of the Road Usunder city, county			for traffic	;
	The	progr	am provides	three fund	ing areas for c	candidate safety pro	ojects:			
		1.	Traffic contr	rol devices						
		2.	Site-specific	·.						
		3.	Research stu	idies and s	afety initiative	es.				
						ns from department presented to the Co				oval.
PROPOS			RECOMMENDAT Inmended the		on approve th	e FY 2014 Traffic	Safety Impro	ovement P	rogram.	
COMMIS	SSION	ACTIO	N:				Blouin	Aye	Vote Nay	Pass
Moved by				Seconded by	y		Cleaveland Miles Reasner			
							Rose Wiley Yanney			
	rision ector		Legal		State Director		1 anney			

Jeremey Vortherms, Office of Traffic and Safety, said Commission approval of the state Fiscal Year 2014 Traffic Safety Improvement Program is requested. Staff recommends approving 50 applications for approximately \$9.7 million. There are 29 site-specific projects, 11 traffic control device projects, and 10 studies as listed in the attachment.

Commissioner Reasner moved, Commissioner Cleaveland seconded the Commission approve the FY 2014 Traffic Safety Improvement Program.





FY 2014 Program Proposal

Jeremey Vortherms Office of Traffic and Safety November 13, 2012

1

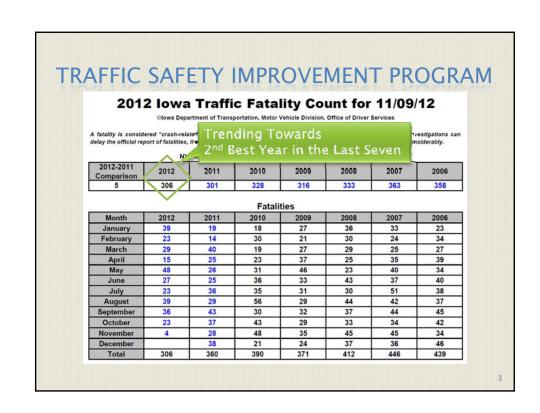
# TRAFFIC SAFETY IMPROVEMENT PROGRAM

# SFY 2014 PROGRAM FUNDING SUMMARY

CATEGORY	NUMBER OF PROJECTS	TOTAL FUNDING
Sites	29	\$ 8,485,040
Traffic Control Devices	11	\$ 556,820
Studies	10	\$ 687,980
Totals	50	\$ 9,729,840

2

1



2 2

		Site Specific – Fully Funded	D		
Applicant	Location	Improvement	Project	Request	Recommend
City of Urbandale	US Hwy 6	Reduce median break by adding raised Island and Eliminate left turn lanes at side entrances	\$150,000.00	\$30,000.00	\$30,000.00
Hamilton County	Co Rd. R-33	Pave 2' shoulders, install safety edge and add Chevrons on curves on a 5 1/2 mi section of R-33	\$1,730,000.00	\$265,000.00	\$265,000.00
City of Fort Dodge	5th Ave South	Convert 4 lane to 3 lane, Install two-way left turn lane, Install traffic signals	\$550,000.00	\$500,000.00	\$500,000.00
City of Des Moines	East 30th Street	Add North-South left turn lanes	\$635,000.00	\$500,000.00	\$500,000.00
City of Des Moines	US 69 & US 6	Median Island Modification - Traffic Signal Pole relocation	\$195,000.00	\$170,000.00	\$170,000.00
City of Des Moines	US Hwy 6	Traffic Signal Upgrade	\$180,000.00	\$150,000.00	\$150,000.00
District #1	IA Hwy 141	Signal Timing & Functional Geometric Improvements	\$500,000.00	\$350,000.00	\$350,000.00
City of Bondurant	US Hwy 65	Install Traffic Signals, Install offset left turns on US 65, add left turn lanes on 32nd St SW	\$716,000.00	\$500,000.00	\$500,000.00
City of Grinnell	1-80	Re-Alignment of the I-80 eastbound exit ramp, dedicated southbound left turn lane, removal of Yield control in the Hwy 146 median and raised island in the east side of intersection.	\$432,040.00	\$432,040.00	\$432,040.00
Polk County	US Hwy 163	Upgrade Signs and add Solar Beacons	\$38,000.00	\$38,000.00	\$38,000.00
Black Hawk County	Co Rd. V-37 (Dysart Rd)	Resurface the roadway, Pave 2' shoulder, Install edgeline rumbles & add turn lane at the Washburn Road intersection	\$1,391,740.00	\$500,000.00	\$500,000.00

		Site Specific – Fully Funded (continued)	ıtinued)		
Applicant	Location	Improvement	Project	Request	Recommend
lowa DOT District #2	US Hwy 18	Install traffic signals @ the intersection of US Hwy 18 & N. Main Street as well as Install 2 railroad crossing gates, cantilevers & prediction circuitry	\$415,000.00	\$415,000.00	\$415,000.00
Black Hawk County	Co Rd. V-37 (Dysart Rd)	Resurface the PCC roadway, increase sight distance, Pave 2' shoulder, Install edgeline rumbles	\$2,212,265.00	\$450,000.00	\$450,000.00
District #2	IA Hwy 3	Four to Three lane conversion	\$75,000.00	\$75,000.00	\$75,000.00
City of Clarion	IA Hwy 3	Upgrade & Replace Traffic Lights & Mast Arm Mounted Traffic Signals	\$54,900.00	\$45,900.00	\$45,900.00
City of Algona	US Hwy 169	Upgrade signals to provide protected left turns for North/South traffic. Improve turning radii, provide full width Right Turns on Minor approach & provide 10' clear zone@ intersection	\$412,000.00	\$412,000.00	\$412,000.00
Humboldt County	Co Rd. C-20	Add 3' paved shoulders with rumbles and Wider painted Edge lines.	\$133,500.00	\$133,500.00	\$133,500.00
Cerro Gordo County	Co. Rd. B-20	Reconstruct Horizontal Curve to a 55 MPH design, widen road from 22' to 24' and place 4" rumble stripes in 1' Paved Shoulder	\$2,100,000.00	\$400,000.00	\$400,000.00
District #2	US-18	Correction of Skew	\$43,600.00	\$43,600.00	\$43,600.00
City of Waterloo	Washington Street (US 218)	Install or replace Overhead or near side signals, add Durable pavement markings.	\$250,000.00	\$250,000.00	\$250,000.00
Dickinson County	130th Street	Widen shoulder to 6', Grade fore slope to 3:1 & Correct Horizontal Curve and Vertical Curve	\$325,000.00	\$325,000.00	\$325,000.00
Plymouth County	C-38 / K-42	Reconstruct Intersection to increase sight distance, widen shoulders to 8' flatten profile and install turn lanes.	\$1,650,000.00	\$200,000.00	\$200,000.00

		Site Specific – Fully Funded (continued)	tinued)		
Applicant	Location	Improvement	Project	Request	Recommend
Crawford County	Co Rd. E-16	Base Widening, Shoulder Paving w/rumble Strips, Safety Edge & Resurfacing	\$1,297,525.00	\$500,000.00	\$500,000.00
City of Muscatine	Cedar Street	Install new Signals and Equipment	\$138,000.00	\$138,000.00	\$138,000.00
Buchanan County	Co Rd. W-35	Place Edgeline and Centerline Rumbles on the 6.95 mile stretch of W35 as well as paving 4' shoulders on 2 curves.	\$90,000.00	\$90,000.00	\$90,000.00
Clinton County	Co Rd. Z-40	Co Rd. Z-40 & Co Rd. E-50 Intersection Realignment	\$72,000.00	\$72,000.00	\$72,000.00
DOT Office of Traffic & Safety	Various Counties	Centerline Rumbles and Edge line Rumbles	\$5,000,000.00	\$500,000.00	\$500,000.00
DOT Office of Traffic & Safety	Various	provide high friction surface treatments for high- crash locations on horizontal curves in the eastern portion of lowa.	\$500,000.00	\$500,000.00	\$500,000.00
DOT Office of Traffic & Safety	Various	provide high friction surface treatments for high- crash locations on horizontal curves in the western portion of Iowa.	\$500,000.00	\$500,000.00	\$500,000.00
		Subtotal	\$21,786,570	\$8,485,040	\$8,485,040
	C Transfer Control of the Control of	Total	\$21,786,570	\$8,485,040	\$8,485,040

		Traffic Control Devices- Fully Funded	papur		
Applicant	Location	Improvement	Project	Request	Recommend
Webster County	Various	Signs on Paved Roads - II	\$47,768	\$29,100	\$29,100
City of Ames	Lincoln Way	Redesign and upgrade Installation of Traffic Signals at the intersection of Lincoln Way and Hayward Street	\$186,300	\$111,500	\$111,500
City of West Des Moines	Various	Traffic Signal Battery Back-up Units at 17 locations through West Des Moines	\$113,900	\$113,900	\$113,900
City of Clarion	IA Hwy 3	Upgrade traffic signals @ IA Hwy 3 & Main Street and US Hwy 3 & 4th Street with new & larger LED lights	\$81,400	\$73,260	\$73,260
Buena Vista County	Co Rd. M-44	Installation of Chevron & Equipment on Curves approx 4 miles north of Storm Lake on Co Rd. M-	\$2,425	\$2,425	\$2,425
City of Orleans	Various	Upgrade old and outdated signs to meet MUTCD	\$1,860	\$1,860	\$1,860
Harrison County	Route F-20-L	Replace Warning & Regulatory signs along Route F-20-L with High intensity faces to meet MUTCD	\$12,000	\$8,150	\$8,150
City of Hedrick	IA Hwy 149	Installation of Solar Beacon on top of Stop Sign and Installation of Yellow beacons on each direction of IA Hwy 149	\$9,975	\$4,975	\$4,975
Cedar County	Y-26 & F-44	Increase Sign Size, Add Curve Signs w/Supplemental Speed Plaques to meet MUTCD	\$3,454	\$1,650	\$1,650
City of Clinton	Mill Creek Parkway	Intersection Conflict System at Mill Creek Parkway & 13th Ave North and 2nd Ave South	\$80,000	\$60,000	\$60,000
DOT – Office of Traffic and Safety	State Wide Locations	Improved Signing at Horizontal Curves Program	\$1,000,000	\$150,000	\$150,000
		Subtotal	\$1,539,082	\$556,820	\$556,820
	Ľ	Traffic Control Devices – Funded By Other Source	ther Source		
Applicant	Location	Improvement	Project	Request	Recommend
District #5	Various	Replace old outdated and poor condition Stop Signs within the District to meet MUTCD	\$20,900	\$20,900	0\$
		Subtotal	\$20,900	\$20,900	0\$
		Lota	\$1.559.982	\$577 720	\$556 820
			300,000,10	071,1100	V20,000

	Traffic Safety Studies – Fully Funded	- Fully Funded		
Applicant	Description	Project	Request	Recommend
City of Clive/City of Urbandale	I-35/80 & Hickman Road Interchange Study	\$110,900	\$110,900	\$110,900
City of Waterloo	Traffic Safety Awareness Campaign	\$20,000	\$20,000	\$20,000
Ringgold County	Posted Bridge Public Awareness Program	\$37,080	\$37,080	\$37,080
DOT-Traffic & Safety *	Work Zone Safety Training	\$115,000	\$55,000	\$55,000
DOT-Traffic & Safety	Analysis: lowa SPF - CMF Development	\$200,000	\$200,000	\$200,000
DOT-Traffic & Safety *	lowa Traffic Safety Data Service (ITSDS)	\$250,000	\$40,000	\$40,000
DOT-Traffic & Safety *	Traffic Safety Forum, Training & Peer Exchange	\$20,000	\$20,000	\$20,000
DOT-Traffic & Safety	Pavement Markings on Low Volume Roads	\$25,000	\$25,000	\$25,000
DOT-Traffic & Safety	Centerline Rumbles Affect on Pavement Joints	\$50,000	\$50,000	\$50,000
DOT-Traffic & Safety *	Local Technical Asistance Program (LTAP)	\$180,000	\$130,000	\$130,000
*On behalf of local governments	Subtotal	\$1,007,980	\$687,980	\$687,980
	Traffic Safety Studies – Funded By Other Source	led By Other Sc	ource	
Applicant	Description	Project	Request	Recommend
DOT-Traffic & Safety	Crash Magic Statewide License Renewal	\$15,000	\$15,000	0\$
DOT-Traffic & Safety	Crash Analysis Research Subscription	\$8,000	\$8,000	0\$
	Subtotal	\$23,000	\$23,000	0\$

	Traffic Safety Studies – Not Funded	- Not Funded		
Applicant	Description	Project	Request	Recommend
DOT-Traffic & Safety	Data Analysis: Crash Facts	\$40,000	\$40,000	\$0
DOT-Traffic & Safety	Development of Iowa Road Safety Audit or Assessment Guidelines	\$30,000	\$30,000	\$0
DOT-Traffic & Safety	Effectiveness of TEAP Studies	\$50,000	\$50,000	\$0
DOT-Traffic & Safety	Safety Improvement Webinar Project	\$25,000	\$25,000	\$0
DOT-Traffic & Safety	Pilot Evaluation of Retro-Reflective Sheeting Performance	\$30,000	\$30,000	\$0
DOT-Traffic & Safety	Measuring Highway Safety Investments	\$40,000	\$40,000	0\$
DOT-Traffic & Safety	Return on Investment in Data & Information Tools for Data-Driven Safety Programs	\$60,000	\$60,000	\$0
DOT-Traffic & Safety	Rural Roads Safety Public Service Announcement	\$20,000	\$20,000	\$0
	Subtotal	\$295,000	\$295,000	0\$
	Total	\$1,325,980	\$1,005,980	\$687,980

Form 102110wd 08-11

> Division Director

Legal

State Director

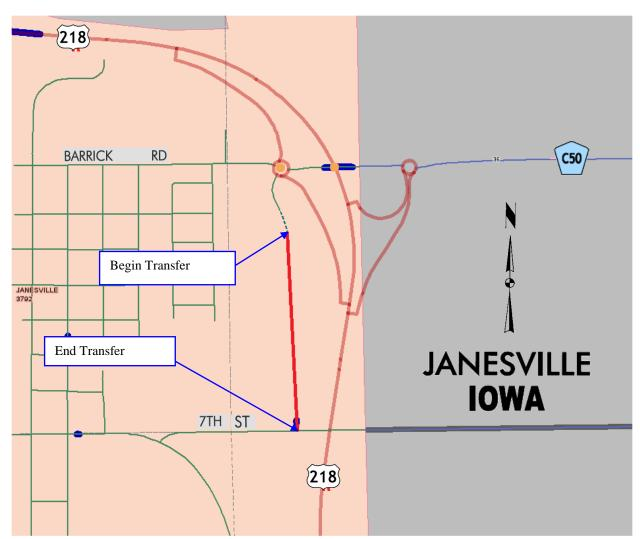
# DEPARTMENT OF TRANSPORTATION COMMISSION ORDER

			COMMICCI	ON ONBER				
Division/B	sureau/Office Highway	Division			Order No.	H-2013-2	22	
Submitted	by John Adam		Phone No.	515-239-1124	Meeting Date	Novem	ber 13, 2	012
Title _	Transfer of Jurisdict	ion – U.S. 218 in	Janesville,	Bremer County				
	ION/BACKGROUND: District 2 has negot. The transfer segment Seventh Street, approached the city will take platransfer. The state will prepare segment.	nt extends from ju coximately 0.368 n ent will be transfer ace upon notificat	st south of mile.  Tred to the cion by the s	Barrick Road (Breaty in its present state to the city of	remer County condition. The time and	Road C5 ne propose date of the	50) south ed transfe he officia	to er to al
	AL/ACTION RECOMMENT It is recommended t as described above	hat the Commissi		the transfer of ju	risdiction for	a portion	of U.S.  Vote Nay	218 Pass
COMMIS	SION ACTION:				Blouin Cleaveland	$\frac{X}{X}$		1 455
Moved by	Cleaveland	Seconded by	Rose		Miles Reasner	X X		
wioved by	Cicaveialiu	Seconded by	NOSU		Reasner Rose Wiley	X X		

Yanney

# **Transfer of Jurisdiction** Location

Bremer County
Description: That portion of U.S. 218 from just south of Barrick Road (Bremer County Road C50) south to Seventh Street, approximately 0.368 mile in length.



# DEPARTMENT OF TRANSPORTATION COMMISSION ORDER

Planning, Programming and Modal Division  Division/Bureau/Office Office of Rail Transportation	Order No. PP	M-2013-23
Submitted by Tamara Nicholson Phone No. 515-239-1052	Meeting Date	November 13, 2012
Title Highway-Railroad Crossing Surface Repair Program (revised 201		•
	To uno propos	2011)
DISCUSSION/BACKGROUND:		
Staff will present the revised 2013 and proposed 2014 Highway-I Program.	Railroad Cross	sing Surface Repair
A listing of the proposed program of projects is attached.		
PROPOSAL/ACTION RECOMMENDATION:		
It is recommended the Commission approve the revised 2013 and Crossing Surface Repair Program projects.	l proposed 20	14 Highway-Railroad
		Vote
COMMISSION ACTION:	Blouin Cleaveland	Aye Nay Pass
Moved by Seconded by	Miles Reasner	
	Rose Wiley Yanney	= = =
Division Legal State Director Director	,	

Stuart Anderson, Planning, Programming and Modal Division, reviewed the Highway-Railroad Crossing Surface Repair program. This program provides assistance for railroads and highway jurisdictions to repair rail/highway grade crossing surfaces. Funding is available to railroads and highway authorities through an annual application program. Applications must be submitted jointly by the railroad and the highway authority. He noted staff presented a recommendation to the Commission at the October workshop for the revised 2013 and proposed 2014 surface projects. The proposed 2014 lowa Highway-Railroad Crossing Surface Repair program includes 12 projects for a total cost of \$833,248. He requested Commission approval of the recommendations as listed in the attachment.

Commissioner Wiley moved, Commission Yanney seconded the Commission approve the revised 2013 and proposed 2014 Highway-Railroad Crossing Surface Repair Program projects. Commissioner Reasner abstained; remaining Commissioners voted aye.

# 2013 Iowa Highway-Railroad Crossing Surface Repair Program Adjustments

County	Fodoral ID	Dailraad	Lighway iuriadiation	Dood location	State Surface Repair
County	Federal ID	Railroad	Highway jurisdiction	Road location	Fund (60 percent)
Black Hawk	<del>307115W</del>	CC	<del>Waterloo</del>	Colorado Street	<del>71,580</del>
Black Hawk	307897M	CC	Waterloo	Rainbow Drive	<del>68,940</del>
Henry	079153A	BNSF	Mount Pleasant	Iris Street	62,400
Johnson	840248E	CIC	North Liberty	230th Street	45,300
Clinton	190366K	UP	Clinton	South 19th Street	83,820

# 2013 Federal-Aid Highway-Railroad Crossing Safety Program Surface Repair Projects

					Federal Safety Funds
County	Federal ID #	Railroad	Highway jurisdiction	Road location	(60 percent)
Black Hawk	911774P	<del>CC</del>	<del>Waterloo</del>	Fletcher Avenue	<del>77,160</del>
Clayton	376154A	DM&E	Guttenberg	Hayden Street	53,449

# 2014 Iowa Highway-Railroad Crossing Surface Repair Program

County	Federal ID	Railroad	Highway jurisdiction	Road location	State Surface Repair Fund (60 percent)
Dickinson	608114W	UP	Dickinson County	320th Avenue	74,040
Dickinson	608108T	UP	Dickinson County	340th Avenue	72,300
Dickinson	608110U	UP	Dickinson County	150th Avenue	156,900
Floyd	606088C	IANR	Floyd	Floyd County S-70	61,440
Story	876072Y	UP	Nevada	Eighth Street	54,996
Linn	307818Y	CCP	Linn County	C Avenue Extension	86,280
Linn	607823V	CCP	Linn County	County Home Road	74,460
Calhoun	307425R	COOP	Manson	Main Street	64,800
Linn	607870G	IANR	Linn County	Blairs Ferry Road	33,300
Clayton	376158C	DM&E	Clayton County	Island Road	44,936
Clayton	376149D	DM&E	Guttenberg	Pearl Street	56,347
Clayton	376156N	DM&E	Guttenberg	Kosciusko Street	53,449
TOTAL					\$833,248

# DEPARTMENT OF TRANSPORTATION COMMISSION ORDER

Division	Bureau/Office	Planning, Prog Office of Rail	Order No. PPM-2013-24						
Submitte	-	ara Nicholson	Transportation	Dhono No	515-239-1052	Meeting Date	November 1	3 2012	
	· —		sing Safety Prog			Meeting Date	110VCIIIOCI I	.5, 2012	
	Title Highway-Railroad Crossing Safety Program (2014)								
DISCUS	DISCUSSION/BACKGROUND:								
	Staff will present the proposed 2014 Highway-Railroad Crossing Safety Program for warning device projects.								
	A listing	of the proposed	d program of pro	ojects is	attached.				
PROPOS	SAL/ACTION	RECOMMENDATIO	ON:						
	It is reco	mmended the C	Commission app	rove the	2014 Highway-R	Railroad Cross	ing Safety Pro	ogram.	
			11		2 7		e s	C	
							Vot Aye Na		
COMMI	SSION ACTIO	ON:				Blouin Cleaveland			
Moved by	y		Seconded by			Miles Reasner			
•			· <u> </u>			Rose Wiley			
Di	vision	Legal	State Dia	rector		Yanney			
	rector	. 0	State Bil						

Stuart Anderson, Planning, Programming and Modal Division, reviewed the Highway-Railroad Crossing Safety Program which provides assistance to railroads and highway jurisdictions to install or upgrade protection devices at highway-railroad crossings. Funding is available to railroads and highway authorities through an annual application program. The program provides 90 percent federal funding for the cost of safety improvements with the remaining 10 percent paid by the highway jurisdiction, railroad or a portion from each. Funding for this program comes from the Federal Highway Railroad Crossing Program which is a subset of the Highway Safety Improvement Program. Staff presented a recommendation at the October Commission workshop for the 2014 safety projects. Today's recommendation is to approve funding for 26 projects and associated statewide crossing closures. The total amount requested is \$4,575,000. He requested Commission approval of the recommendations as attached to the commission order.

Commissioner Rose moved, Commissioner Yanney seconded the Commission approve the 2014 Highway-Railroad Crossing Safety Program. Commissioner Reasner abstained; remaining Commissioners voted aye.

# Highway-Railroad Crossing Safety Program 2014 Program

В/С	Federal ID #	Applicant*	Railroad	Highway jurisdiction	Road location	Present warning device	Type of improvement	Federal funds
3.3	095329Y	RR	BNSF	Adams County	Chestnut Avenue	Crossbucks	Signals w/gate arms	\$200,000
3.2	190326M	RR	UP	Boone County	G Avenue	Crossbucks	Signals w/gate arms	\$180,000
3.0	004966E	RR	BNSF	Lee County	lowa 27	Signals w/gate arms	CWT circuitry upgrade	\$45,000
2.8	079091E	RR	BNSF	Lucas County	480th Lane	Crossbucks	Signals w/gate arms	\$195,000
2.8	190460Y	НА	UP	Cedar County	Charles Avenue	Crossbucks	Signals w/gate arms	\$150,000
2.7	067368P	RR	BNSF	Sioux County	320th Street	Crossbucks	Signals w/gate arms	\$180,000
2.7	078030K	RR	BNSF	Montrose	Main Street	Crossbucks	Signals w/gate arms	\$180,000
2.7	190454V	RR	UP	Cedar County	Franklin Avenue	Crossbucks	Signals w/gate arms	\$200,000
2.4	079044W	RR	BNSF	Jefferson County	Tangerine Avenue	Crossbucks	Signals w/gate arms	\$200,000
2.4	385708A	НА	DME	Spencer	10th Avenue East	Crossbucks	Signals w/gate arms	\$170,000
2.3	875984F	RR	UP	Wallingford	St. James Avenue	Signals	Signals w/gate arms	\$160,000
2.0	074373D	RR	BNSF	Pacific Junction	Lincoln Avenue	Crossbucks	Signals w/gate arms	\$195,000
1.8	067373L	RR	BNSF	Sioux County	290th Street	Crossbucks	Signals w/gate arms	\$170,000
1.8	078040R	RR	BNSF	Lee County	245th Avenue	Crossbucks	Signals w/gate arms	\$180,000
1.8	185973M	RR	UP	Sioux County	360th Street	Crossbucks	Signals w/gate arms	\$180,000
1.7	063231G	RR	BNSF	Fort Madison	33rd Street	Crossbucks	Signals w/gate arms	\$165,000
1.7	063329K	RR	BNSF	Danville	N. Main Street	Signals w/gate arms	CWT circuitry upgrade	\$50,000
1.7	097431L	RR	BNSF	Plymouth County	120th Street	Crossbucks	Signals w/gate arms	\$180,000
1.6	185862V	RR	UP	O'Brien County	Marietta Road	Crossbucks	Signals w/gate arms	\$195,000
1.6	876180V	RR	UP	Sheffield	255th Street	Crossbucks	Signals w/gate arms	\$225,000
1.5	604459D	RR	UP	Corydon	West Street	Crossbucks	Signals w/gate arms	\$165,000
1.5	193082R	RR	UP	Poweshiek County	350th Avenue	Crossbucks	Signals w/gate arms	\$165,000
1.4	190374C	RR	UP	Clinton	S. 54th Street	Crossbucks	Signals w/gate arms	\$275,000
1.4	196365Y	RR	UP	Cerro Gordo County	340th Street	Crossbucks	Signals w/gate arms	\$180,000
1.4	200930K	RR	UP	Webster County	175th Street	Crossbucks	Signals w/gate arms	\$160,000
1.4	063234C	RR	BNSF	Fort Madison	21st Street	Crossbucks	Signals w/gate arms	\$200,000
							Crossing closures statewide	\$30,000

**Total** \$4,575,000

<sup>\*</sup> HA = Highway authority

Form 102110wd 04-09

# DEPARTMENT OF TRANSPORTATION COMMISSION ORDER

Phone No. 515-239-1027

Order No. PPM-2013-25

Planning, Programming and Modal Division

Division/Bureau/Office Office of Systems Planning

Submitted by	Craig Markley	Phone No 51:	5-239-1027	Meeting Date	Novemb	per 13, 20	)12
Title F	Revitalize Iowa's Sound Economy (I	RISE) Applicati	on – Spirit La	ke (Delegation	on)		
DISCUSSIO	DN/BACKGROUND:						
roui on t thar	city of Spirit Lake submitted a RIS and requesting a grant to assist in con the northeast side of town. This project 20 acres for light industrial and mappleted by September 2013.	struction of appeted is necessary	roximately 74 to provide acc	0 feet of new ess to four le	v roadway ots totaling	located g more	
The	evaluation and rating for the projec	t will be discuss	ed.				
PROPOSAL	L/ACTION RECOMMENDATION:						
job	recommended the Commission, basecreation, award a RISE grant of \$15 chever is less, from the city share of	60,519 or up to 5	0 percent of the		-		
COMMISS	ION ACTION:			Blouin	Aye	Vote Nay	Pass
COMINISS	ION ACTION:			Cleaveland Miles			
Moved by	Seconded by			Reasner Rose Wiley Yanney			
Divis Direc	ion Legal Sta	te Director		1 anney			

Craig Markley, Office of Systems Planning, presented a RISE Local Development application from the city of Spirit Lake to construct approximately 740 feet of new roadway on the northeast side of town to provide access to four lots totaling more than 20 acres for light industrial and manufacturing purposes. Under RISE Local Development criteria this project received a rating of 46 points. The total estimated project cost is \$301,038. The city is requesting a RISE grant of \$150,519 and will provide a 50 percent local match. He introduced Mark Stevens, Spirit Lake City Administrator.

Mr. Stevens said the city is in partnership with lowa Lakes Electric Cooperative and local and county development corporations to develop the new East Lake Industrial Park. The property is located on Iowa 9 and U.S. 71 on the east side of the city near East Lake, Okoboji. The application for Commission consideration today is for the initial segment of the street from 255<sup>th</sup> Ave east into the park about 740 feet. Their plan is to construct the street as well as associated infrastructure to open four lots for development in the business park which will ultimately have at least 12 lots totaling 130 acres. On one of the four lots FedEx Distribution is building a new facility that they hope to open in May 2013. The street will serve FedEx as well as other future property buyers. They also have plans for continuing the extension of the street to the city industrial park and eventually connecting to the south on lowa 9 and U.S. 71. They are prepared to move ahead with this street construction in early spring of 2013 so they can be ready for FedEx.

Mr. Markley reviewed staff's recommendation.

Commissioner Cleaveland moved, Commissioner Wiley seconded the Commission, based on the capital investment commitment and potential for future job creation, award a RISE grant of \$150,519 or up to 50 percent of the total RISE-eligible project costs, whichever is less, from the city share of the RISE fund. All voted aye.

# RISE LOCAL DEVELOPMENT FUNDING September 2012 SUMMARY

Applicant:

City of Spirit Lake

Multiyear?: No

Multijurisdiction?: No

ROAD PROJECT LOCATION AND DESCRIPTION:

To construct approximately

740 feet of new roadway located on the northeast side of town.

ASSOCIATED ECONOMIC DEVELOPMENT: This project will provide access to four lots totaling more than 20 acres for light industrial and manufacturing purposes.

PROJECT FINANCING:

Roadway Project Cost: RISE (Total): \$301,038 \$150,519 Local Match (Total): Up-Front: \$150,519 \$150,519

Grant:

\$150,519

NPV of Loan Repayment: Effective Match Percent: 0 50

Loan: Loan Terms: 9 Yrs. 0

Up-front Participation Sources:

Private:

\$150,519

Int.:

0 %

Local Match (Total):

Public:

\$150,519

PROJECT EVALUATION:

Development Potential (35): Economic Impact and Cost Effect. (20): 15 6

Local Commit. and Initiative (35):

17

Transportation Need (4): Local Economic Need (6): 4 4

Total Rating:

46

Jobs:

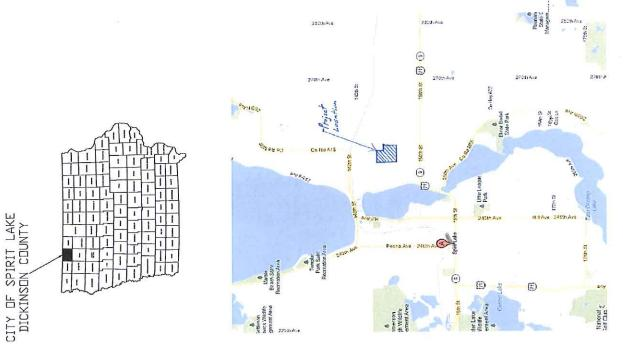
10

## STAFF RECOMMENDATION:

Award a grant of \$150,519 or up to 50 percent of the RISE-eligible project cost, whichever is less. Funding will come from the city share of the RISE Fund.

# Ohedred by Sus All helpst Na \$5003 OUTLOT'A' 106.5 ACRES 4.23 ACRES 2 4.76 ACRES 3.82 ACRES PROPOSED DEVELOPMENT

# **SPIRIT LAKE**



Form 102110wd 04-09

> Division Director

Legal

State Director

# DEPARTMENT OF TRANSPORTATION COMMISSION ORDER

Division/Bureau	Planning, Progra Office Office of System	Order No. I	PPM-2013-26				
	Craig Markley		515-239-1027	Meeting Dat		mber 13, 2	012
· -	vitalize Iowa's Sound I						
	BACKGROUND:	<i>y</i> ( <i>y</i> ) <b>F</b> F		<u>, , , , , , , , , , , , , , , , , , , </u>			
round Precisi to thre	ty of Story City submi- requesting a grant to a ion Parkway located or e lots totaling more tha pated to be completed by	ssist in construction of the southeast side of an 26 acres for industri	an approximately town. This projec	715-foot et is necessa	extension ry to prov	of vide access	
The ev	valuation and rating for	the project will be dis	scussed.				
PROPOSAL/A	CTION RECOMMENDATION	:					
job cre	commended the Commeation, award a RISE gever is less, from the ci	rant of \$136,756 or up	to 50 percent of t		-		
COMMISSION	N ACTION:			Blouin	Aye	Vote Nay	Pass
Moved by		Seconded by		Cleaveland Miles Reasner	i		
Moved by				Rose			
				Wiley Yanney			

Craig Markley, Office of Systems Planning, reviewed a RISE Local Development application from the city of Story City to construct an approximate 715-foot extension of Precision Parkway to provide access to three lots totaling more than 26 acres for industrial and manufacturing purposes. Under RISE Local Development criteria the project received a rating of 41 points. Total estimated project cost is \$273,511 and the city is requesting a RISE grant of \$136,756 and will provide a 50 percent local match. He introduced Mark Jackson, City Administrator, Story City.

Mr. Jackson introduced Mike Jensen, Mayor, and said Mr. Markley provided a good overview. The only comment he would add is that they are turning companies away because they do not have an existing facility available. They have a private developer building a spec building and they want to open up another 26 acres in this industrial area. Currently, the city owns 114 acres along I-35. Four companies are located there that have an evaluation of about \$28 million and employ 150 individuals. The city has already invested \$5 million in this area. They see that there is a need for continued economic growth in this area. He expressed appreciation for the Commission's consideration.

Mr. Markley reviewed the recommendation of staff.

Commissioner Reasner moved, Commissioner Rose seconded the Commission, based on the capital investment commitment and potential for future job creation, award a RISE grant of \$136,756 or up to 50 percent of the total RISE-eligible project cost, whichever is less, from the city share of the RISE fund. All voted aye.

# RISE LOCAL DEVELOPMENT FUNDING September 2012 SUMMARY

Applicant:

City of Story City

Multiyear?: No

Multijurisdiction?: No

To construct an approximately ROAD PROJECT LOCATION AND DESCRIPTION: 715 foot extension of Precision Parkway located on the southeast side of town.

This project will provide access to ASSOCIATED ECONOMIC DEVELOPMENT: three lots totaling more than 26 acres for industrial and manufacturing purposes.

PROJECT FINANCING:

Loan:

Loan Terms:

Roadway Project Cost: RISE (Total): Grant:

\$136,756 \$136,756 0

\$273,511

0

0 %

Local Match (Total): Up-Front:

\$136,755 \$136,755

NPV of Loan Repayment: Effective Match Percent:

0 50

**Up-front Participation Sources:** Private:

Public:

\$136,755

Local Match (Total):

\$136,755

PROJECT EVALUATION:

15 Development Potential (35): Economic Impact and Cost Effect. (20): 2 17 Local Commit. and Initiative (35): 4 Transportation Need (4): 3 Local Economic Need (6):

Yrs.

Int.:

Total Rating:

41

Jobs:

0

### STAFF RECOMMENDATION:

Award a grant of \$136,756 or up to 50 percent of the RISE-eligible project cost, whichever is less. Funding will come from the city share of the RISE Fund.

# 3.5 Acres 17.0 Acres 6.0 Acres

Story City

Form 102110wd 04-09

> Division Director

Legal

State Director

# DEPARTMENT OF TRANSPORTATION COMMISSION ORDER

Planning, Programming and Mod Division/Bureau/Office Office of Program Management		Order No. PP	M-2013-27	
	none No. 515-239-1500	Meeting Date		r 13, 2012
Title 2013-2017 Iowa Transportation Improven	·	='		,
DISCUSSION/BACKGROUND:	-			
A proposed amendment to the highway section Program (Program) will be presented. The program (DOT) to advance three interest addition, nine new projects that involve investigately will be added to the program in FY 20 begin in 2013.	roposed amendment will a state stewardship projects stments in non-interstate	allow the Iov to fiscal year pavement m	wa Departm ar (FY) 201 odernizatio	nent of 3. In n and
The Program changes were possible because Program was approved in June. The addition project lettings, Iowa DOT budget savings, a amounts.	al funding is available du	e to favorab	le construct	
A list of project changes recommended for the Improvement Program is attached.	ne highway section of the	2013-2017	Iowa Trans	portation
PROPOSAL/ACTION RECOMMENDATION:				
It is recommended the Commission approve Improvement Program as listed.	changes to the 2013-201	7 Iowa Tran	sportation	
COMMISSION ACTION:		Blouin Cleaveland		ote Nay Pass
Moved by Seconded by		Miles Reasner		
		Rose Wiley		

Yanney

Jon Ranney, Office of Program Management, said over the past couple months staff has been discussing with the Commission a proposed amendment to the highway section of the 2013-2017 Highway Transportation Improvement Program. Last month an initial recommendation was presented to the Commission. The proposed amendment will advance three interstate stewardship projects to fiscal year 2013. In addition, nine new projects involving investments in non-interstate pavement modernization and safety will be added to the 2013 program. It is expected these projects will be let and constructed in 2013. He requested Commission approval as shown in the attachment.

Commissioner Cleaveland moved, Commissioner Reasner seconded the Commission approve changes to the 2013-2017 Iowa Transportation Improvement Program as listed.

Commission Chair Miles commended staff on having shovel-ready projects so that when we end up with a few extra dollars, we can get those into the pipeline.

All voted aye.

				Project Estimated Costs X \$1000			\$1000	
<u>County</u>	Rout	<u>e</u> <u>Location</u>	Type of Work	<u>2013</u>	<u>2014</u>	<u>2015</u>	<u>2016</u>	<u>2017</u>
<u>Interstate</u> Stewardship								
Dallas	80	0.6 mi W of Co Rd F60 to 2 mi W of Polk Co (WB)	Pavement Rehab	8050		-8050		
Decatur	35	Just S of IA 2 to Clarke Co (SB)	Grade and Pave	25080			-	29908
Pottawattamie	29	Mills Co to IA 92 (SB)	Pavement Rehab	8050		-2902		
Non-Interstate Pavement Modernization								
Boone	210	Dallas Co to Madrid	Pavement Rehab	2500				
Fayette	3	Bremer Co to Oelwein	Pavement Rehab	6000				
Lyon	182	US 18 in Inwood to IA 9	Pavement Rehab	4900				
Page	2	Middle Tarkio River to Clarinda	Pavement Rehab/Widen	5000				
Scott	130	Cedar Co to Co Rd Y52	Pavement Rehab	6500				
Story	210	In Maxwell (Sidewalk Ramps)	Pavement Rehab	200				
Warren	65	Liberty Center to Co Rd G58	Pavement Widen	2400				
<u>Safety</u>								
Clinton/Jackson	61	Welton to Maquoketa	Pavement Widen	1800				
Warren	28	0.5 mi S of IA 5	Guardrail	265				
				70745	-	10952	-	29908
• Three projects are being advanced from later years of the 2013-2017 Highway Program to 2013.								

<sup>•</sup> Other projects are pavement rehabilitation/maintenance projects that were planned for outer years of the 2013-2017 Highway Program, but not identified.

# 1:58 p.m. Public Input – Scenic Byways

Robert Mortenson, Western Skies Scenic Byway
Colennda Mortenson, Western Skies Scenic Byway
John Mazzello, Lincoln Highway Heritage Byway
Deneb Woods, Delaware Crossing Scenic Byway
Jared Nielsen, Driftless Area & River Bluffs Scenic Byway
Brenda Balk, Winneshiek County Convention & Visitors Bureau
Mallory Marlatt, Grant Wood & Delaware Crossing
Rod Marlatt, Fayette County Conservation Director
Lilly Jensen, Winneshiek County Conservation Board
Katy Anderson, Historic Hills Scenic Byway
Detra Dettman, Historic Hills Scenic Byway
Peter Hoehnle, Iowa Valley Scenic Byway

Detra Dettman, Director, Pathfinders RC&D, a non-profit organization in Fairfield, said she represents some lowa byways regarding MAP-21 legislation. The byways support Option A for some of the reasons discussed this morning. In particular, they would be able to go after funding for larger projects as their concern is how the trickle down is going to affect those available dollars. Another concern is the multi-RPA region effect.

Ms. Dettman said she has concerns with how the input was acquired. The byways, in general, have not been brought to the table. Most of the byways are under the guidance of non-profit organizations so they are not directly tied to the RPAs and were not asked for their input. Because of that disconnect, they are concerned about the dependence on the RPAs and MPOs if looking at option D for future projects. Most byways involve multiple regions. Her byway in southern lowa spans four counties involving three RPA regions. The Great River Road spans the eastern side of lowa and involves many RPA regions. Trying to get all those RPAs on board would be a big task.

Ms. Dettman said because the byways aren't tied in with the RPAs/MPOs, the RPAs/MPOs are not champions of the byways so an educational process has to take place. The RC&Ds, the non-profits, have worked with the local coalition members and have worked on the sustainability project for the DOT that resulted in the byway signs. The byway coordinators have been working with the local folks but, again, there is a disconnect from the RPAs so they will have to look at a big change moving forward because, right now, their projects probably are not going to be valued and they will have to do a lot of education to be looked at fairly by the RPAs and MPOs.

Ms. Dettman said there was talk this morning about looking at projects that were funded through the National Scenic Byway program. She cautioned the Commission in doing that because if going back three, five, or ten years, there were very few active byways. Loess Hills and Great River Road received most of the funds. Through the support of the DOT and the sustainability project, the byways are poised to get projects going in all parts of the state. They are in a growth period and want to keep moving forward and don't want unintended consequences jeopardizing what they can do with the byways.

Commission Chair Miles expressed appreciation for the byway's perspective.